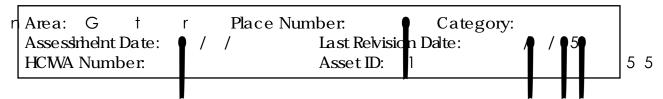


City of Greater Geraldton Municipal Inventory of Heritage Places Place Record



PLACE DETAILS

e Name:

Other Names: n Type of Place:

Address: n

e e Sukoturb:

е

5 t t r

5 † †

LOCATION

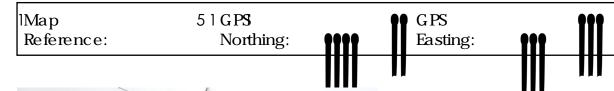




Photo Description:

n ee n r t t r

U

CT	${ m I\!E}$	\mathbf{D}	ы	$\Gamma \Lambda$	П	C
SI.	ш	v.	ر نا	Δ	ш	•

Lot No.: †
Reserv No.: Assess No.: 5
Dia/Plan: Vol/Fol:

USE OF PLACE

e e de Origin e e de Cumer

OriginathUse: CurrentrUse: Ownership:

Public Access:

e Occupied:

DESCRIPTION

Walls: t а t e/r **d**rRoof:r n rr е Condition: а r Integrity: Original fabric: Modifications: ad e atae a rer ae aoe ae trr rt t n t e te ar dia n ф a Œ e erdre re terra et a a t t ee n a oda td а t r tr ddn. anrt e е m е e da t r

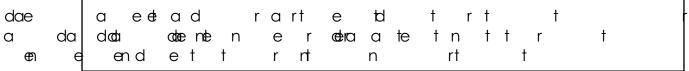
HISTORY

ConstructionDate: Source:

Architerat: n Builden: n

aee d rosen edar td mrer t e da ee rranr erl te te † † t t rr а n e eane d d t merd е † a t **t** † rt а

STATEMENT OF SIGNIFICANCE



MANAGEMENT CATEGORY

	Management Category: Level of Significance: e e G t t t t t :							
е	e a od neod te e/	tn r r t t						
	a t							
	eManagemoenne en oed e di	t nr						
	Recompende a titone ne a edr th							
	a e e e ae ate tet	at rt						

OTHER LISTING S

n t t r

SUPPORTING INFORMATION

OTHER PHOTOS




Photo Description: // n G r edotatet a r

 $1 G 1 t r_{A} / 15 : e a$