

City of Greater Geraldton Municipal Inventory of Heritage Places Place Record

Area: Geraldton	Place Nur	nber:	352	Catego	ory:	2
Assessment Date:	24/10/1996	LastRev	vision	Date:	11/0	3/2010
HCWA Number:	13744	AssetID):		MCH	H126853

PLACE DETAILS

Name:	House
Other Names:	94 Sanford Street, cnrCathedral Avenue
Type of Place:	House
Address:	94 Sanford Street, cnrCathedral Avenue
Suburb:	Geraldton

LOCATION

Мар	15.15	GPS	6814473.00	GPS	266737.000
Reference:		Northing:	0000	Easting:	000




Photo Description: 21/01/2010 Tanya Henkel Prominent comer location.

SITE DETAILS				
Lot No.:	Lot 5			
Reserv No.:		Assess No.:	20592	
Dia/Plan:		Vol/Fol:		

USE OF PLACE

Original Use: Current Use:	Residence Office		
Ownership:			
Public Access:	No	Occupied:	Occupied

DESC RIPTION

Walls:	Weatherboard	Roof:	Zincalume		
Condition:	Good	Integrity:			
Original fabric:					
Modifications:	Concrete tile	roofreplaced			

Situated on prominent comer location, this large timber framed and we atherboard clad house has a zincalume hipped roof which extends to cover the surrounding verandahs which are supported on tume q 9

STATEMENT OF SIG NIFICANCE

G iven its large size, prominent location and use of decorative elements




Photo Description: 3/08/2007 Rod Milne Prior to removal of tiled roof.




Photo Description: 24/10/1996 Suba & Grundy Tiled roof which was replaced with zincalume in 2009.