

е

е

# City of Greater Geraldton Municipal Inventory of Heritage Places Place Record

3

3


	Area: d not	Place Number: r Category:	3	5	1
Ø /	Assessme Po Date:	60 / 1220st Revission Dase: 1		2	
0	HCWA Number:	<b>Asset31D</b> : 1	6	2	

# PLACE DETAILS

е	Name:	0							
$\epsilon$	Other <b>Ne</b> mes:	6	t d	at	†		111	r	r
е	Type of Place:	0							
$\epsilon$	Addresse	6	t d	at	†		111	r	r
	Suburb:		nda a			1			

# LOCATION

Мар	8	8 080	GPS	6000 1	1	<b>G</b> PS	3	66	21
Reference	00		Northing000			Easting:			



#### 

#### SITE DETAILS

Lot No.: o † 2

Reserv No.: 0 8 Assess No.: Dia/Plan: Vol/Fol:

## **USE OF PLACE**

e e e Original Use: d n e e e Current Use: d n

Ownership:

Public Access: o e Occupied: d

### **DESCRIPTION**

e / Walls: not e Roof: ro dit noo G Condition: do Integrity:

Original fabric:

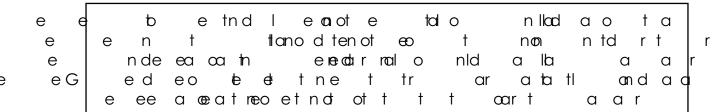
eee Modifications: on tho of a r r

nocet not o tenotrnd ra 0 a a a oor atnea of tilt tritod ee te n a a tn nad a a Ι е ndl ndne etarodn a lb od tho е an aorr е ntde t e t net roeot tron nad n r nd dtr е 9 е Ħ non a of rt o а ra ot t æd œ

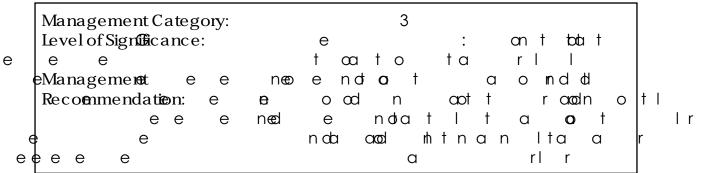
1

n 2 a

# STATEMENT OF SIGNIFICANCE



## **MANAGEMENT CATEGORY**



### OTHER LISTINGS

ootnt Ι r

## SUPPORTING INFORMATION

#### OTHER PHOTOS

n9 dta

2 e r 5 1

1

 $\infty$ 




Photo Description:

99 6 5 1 1 1 1

nad r

e e o find tonot o III a I

80 n9 dta 2 er5 1 1 ao